




See More Online

KPF: Key Property Facts

An Analysis of This Property & The Local Area

Friday 24th January 2025



133, CROSBY ROAD SOUTH, LIVERPOOL, L21 1ES

Landwood Group

77 Deansgate Manchester M3 2BW 0161 710 2010 Heather.twiss@landwoodgroup.com https://landwoodgroup.com/





Property

Overview









Property

Type: Terraced

Bedrooms:

Plot Area: 0.03 acres **Council Tax:** Band A **Annual Estimate:** £1,559 Title Number: MS219390 **UPRN:** 41022457

Freehold Tenure:

Local Area

Sefton **Local Authority: Conservation Area:** No

Flood Risk:

Rivers & Seas No Risk

 Surface Water Very Low **Estimated Broadband Speeds**

(Standard - Superfast - Ultrafast)

16 80

mb/s mb/s

10000

mb/s







Mobile Coverage:

(based on calls indoors)











Satellite/Fibre TV Availability:









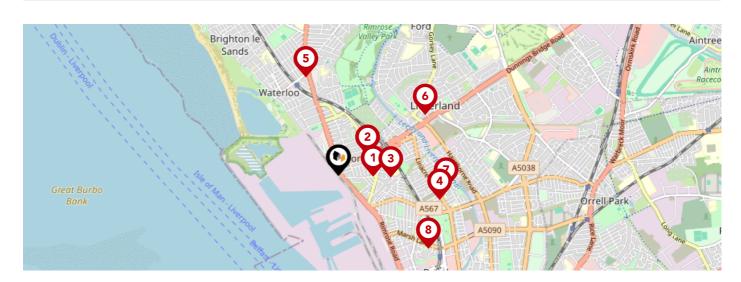






Schools

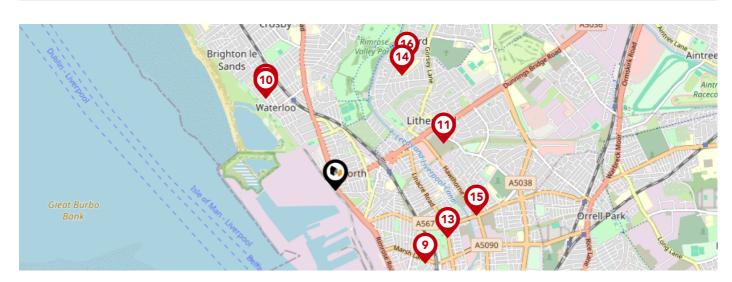




		Nursery	Primary	Secondary	College	Private
1	Educ8 Liverpool Ofsted Rating: Requires improvement Pupils: 25 Distance:0.3			✓		
2	Rimrose Hope CofE Primary School Ofsted Rating: Outstanding Pupils: 349 Distance:0.31		\checkmark	0		
3	Our Lady Star of the Sea Catholic Primary School Ofsted Rating: Good Pupils: 212 Distance: 0.45		▽			
4	Lander Road Primary School Ofsted Rating: Good Pupils: 253 Distance:0.91		▽			
5	Waterloo Primary School Ofsted Rating: Good Pupils: 434 Distance:0.92		\checkmark			
6	English Martyrs' Catholic Primary School Ofsted Rating: Good Pupils: 453 Distance:0.93		✓			
7	St Elizabeth's Catholic Primary School Ofsted Rating: Good Pupils: 437 Distance:0.95		✓			
8	Thomas Gray Primary School Ofsted Rating: Good Pupils: 280 Distance:1.01		\checkmark			

Schools





		Nursery	Primary	Secondary	College	Private
9	All Saints Catholic Primary School Ofsted Rating: Good Pupils: 362 Distance:1.01		✓			
10	St Edmund's and St Thomas' Catholic Primary School Ofsted Rating: Good Pupils: 308 Distance:1.02		igstar			
11	St Philip's Church of England Controlled Primary School Ofsted Rating: Good Pupils: 204 Distance:1.04		\checkmark			
12	St John's Church of England Primary School Ofsted Rating: Good Pupils: 193 Distance:1.05		\checkmark			
13	Linacre Primary School Ofsted Rating: Requires improvement Pupils: 139 Distance:1.07		\checkmark			
14	Hatton Hill Primary School Ofsted Rating: Good Pupils: 347 Distance:1.18		\checkmark			
15)	Greenacre Community Nursery School Ofsted Rating: Good Pupils: 69 Distance:1.26	▽				
16	Our Lady Queen of Peace Catholic Primary School Ofsted Rating: Good Pupils: 148 Distance:1.3		$\overline{\checkmark}$			

Transport (National)





National Rail Stations

Pin	Name	Distance
1	Seaforth & Litherland Rail Station	0.43 miles
2	Waterloo (Merseyside) Rail Station	0.79 miles



Trunk Roads/Motorways

Pin	Name	Distance	
1	M57 J7	3.34 miles	
2	M57 J6	4.78 miles	
3	M58 J1	5.68 miles	
4	M57 J5	5.34 miles	
5	M57 J4	5.7 miles	



Airports/Helipads

Pin	Name	Distance
•	Speke	11.03 miles
2	Highfield	21.68 miles
3	Manchester Airport	31.44 miles
4	Leeds Bradford Airport	62.2 miles



Transport (Local)





Bus Stops/Stations

Pin	Name	Distance
1	Riversdale Road	0.04 miles
2	Elm Drive	0.09 miles
3	Port of Liverpool	0.08 miles
4	Parker Avenue	0.25 miles
5	Caradoc Road	0.26 miles



Ferry Terminals

Pin	Name	Distance
1	Liverpool Belfast Ferry Terminal Bootle	1.54 miles
2	Liverpool Isle of Man & Dublin Terminal	4.13 miles



Landwood Group

Data Quality

We are committed to comprehensive property data being made available upfront to make the home buying and selling process quicker, easier and cheaper. This is why we have partnered with Sprift, the UK's leading supplier of property-specific data.



Contains public sector information licensed under the Open Government License v3.0

The information contained within this report is for general information purposes only and to act as a guide to the best way to market your property for the asking price.

Sprift Technologies Ltd aggregate this data from a wide variety of sources and while we endeavour to keep the information up to date and correct, we make no representations or warranties of any kind, express or implied, about the completeness, accuracy, reliability, of the information or related graphics contained within this report for any purpose.

Any reliance you place on such information is therefore strictly at your own risk. In no event will we be liable for any loss or damage including without limitation, indirect or consequential loss or damage, or any loss or damage whatsoever arising from loss of data or profits arising out of, or in connection with, the use of this report.



Landwood Group

77 Deansgate Manchester M3 2BW 0161 710 2010

Heather.twiss@landwoodgroup.com https://landwoodgroup.com/





















